

India Meteorological Department (Ministry of Earth Sciences)

HOURLY UPDATE ON CYCLONIC STORM 'GULAB'

BULLETIN NO. 12

DATE: 26-09-2021 TIME OF ISSUE: 2330 HRS IST

DATE/TIME (ICT) OF	DACED ON 20 00 2004 (2000 LIDG LCT)			
DATE/TIME (IST) OF OBSERVATION	BASED ON 26-09-2021 (2230 HRS IST)			
LOCATION LATITUDE/LONGITUDE	THE CYCLONIC STORM 'GULAB' (PRONOUNCED AS GUL-AAB) OVER NORTH COASTAL ANDHRA PRADESH MOVED NEARLY WESTWARDS WITH A SPEED OF 26 KMPH DURING LAST 06 HOURS, LAY CENTRED AT 2230 HRS IST OVER NORTH COASTAL ANDHRA PRADESH NEAR LAT. 18.4°N AND LONG. 83.5°E, ABOUT 180 KM WEST-SOUTHWEST OF GOPALPUR (ODISHA) & 60 KM WEST-NORTHWEST OF KALINGAPATNAM (ANDHRA PRADESH).			
	THE LANDFALL PROCESS HAS BEEN COMPLETED, HOWEVER THE SYSTEM MAINTAINS ITS CYCLONIC INTESNITY AND LIKELY TO MOVE NEARLY WESTWARDS AND WEAKEN INTO A DEEP DEPRESSION DURING NEXT 4-5 HOURS.			
CURRENT INTENSITY	65-75 KMPH GUSTING TO 85 KMPH			
PAST MOVEMENT	MOVED NEARLY WESTWARDS WITH A SPEED OF 31 KMPH DURING PAST 06 HOURS.			
FORECAST MOVEMENT AND INTENSITY	IT IS LIKLEY TO WEAKEN INTO DEEP DEPRESSION DURING NEXT 4-5 HOURS AND MOVE NEARLY WESTWARDS.			
FORECAST RAINFALL	• 26 TH SEP: LIGHT TO MODERATE RAINFALL AT MOST PLACES WITH HEAVY TO VERY HEAVY FALLS AT A FEW PLACES & AND EXTREMELY HEAVY RAINFALL (≥ 20 CM) AT ISOLATED PLACES VERY LIKELY OVER SOUTH ODISHA AND NORTH COASTAL ANDHRA PRADESH; HEAVY TO VERY HEAVY FALLS AT ISOLATED PLACES IS ALSO LIKELY OVER TELANGANA AND HEAVY FALLS AT ISOLATED PLACES OVER NORTH INTERIOR ODISHA & CHHATTISGARH. • 27 TH SEP: LIGHT TO MODERATE RAINFALL AT MOST PLACES WITH HEAVY TO VERY HEAVY & EXTREMELY HEAVY RAINFALL (≥ 20 CM) AT ISOLATED PLACES VERY LIKELY OVER SOUTH CHHATTISGARH; HEAVY TO VERY HEAVY FALLS AT ISOLATED PLACES OVER ODISHA, TELANGANA & VIDARBHA AND HEAVY RAINFALL AT ISOLATED PLACES OVER COASTAL WEST BENGAL & NORTH CHATTISGARH.			

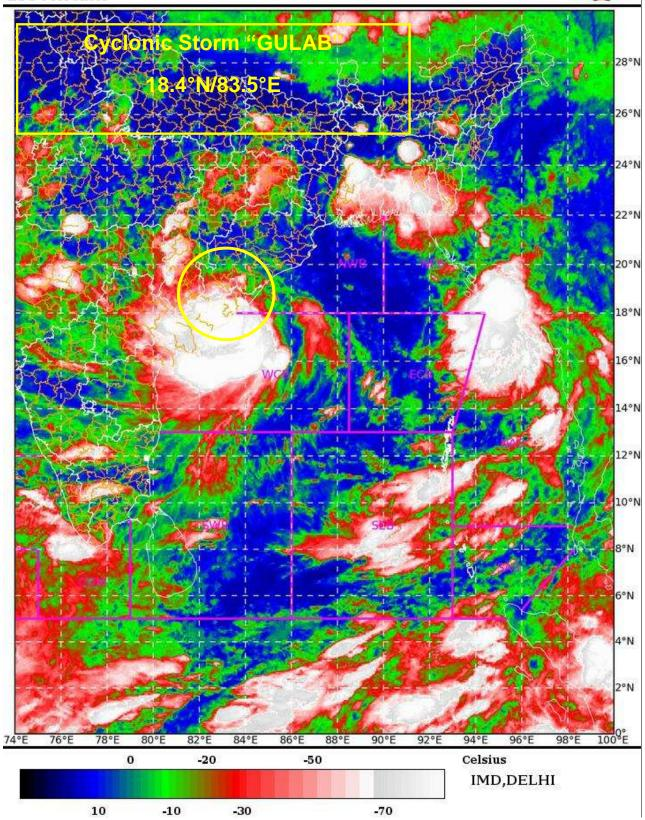
FORECAST WIND SPEED (KMPH)

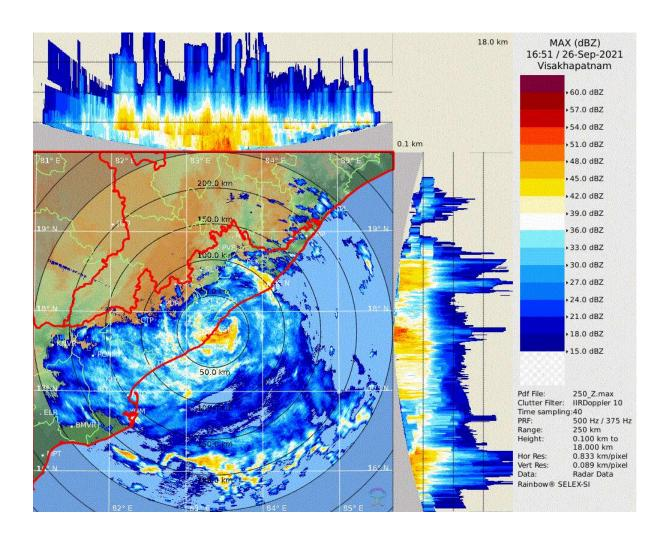
65-75 KMPH GUSTING TO 85 KMPH FOR NEXT 2-3 HOURS AND GRADUALLY DECREASE THEREAFTER

SAT : INSAT-3D IMG IMG_TIR1_TEMP 10.8 um 26-09-2021/(1630 to 1656) GMT 26-09-2021/(2200 to 2226) IST



L1C Mercator

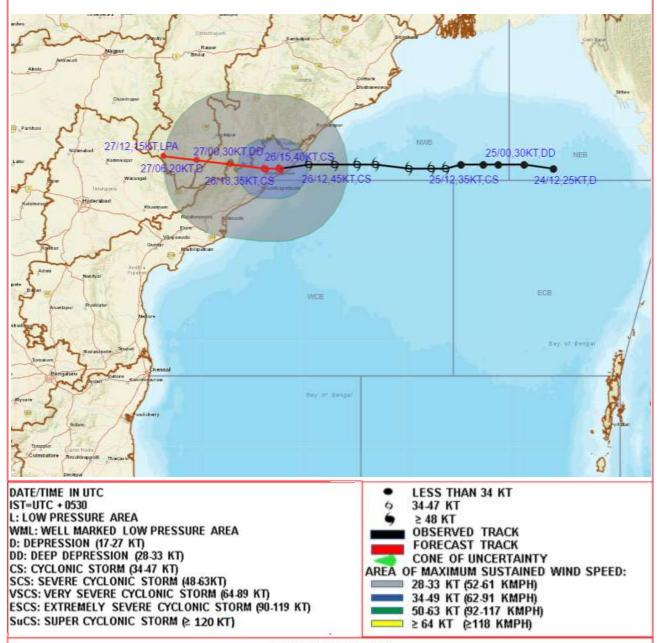




Reflectivity imagery from Doppler weather RADAR Vishakhapatnam based on 2221 hrs IST of 26^{th} September 2021.



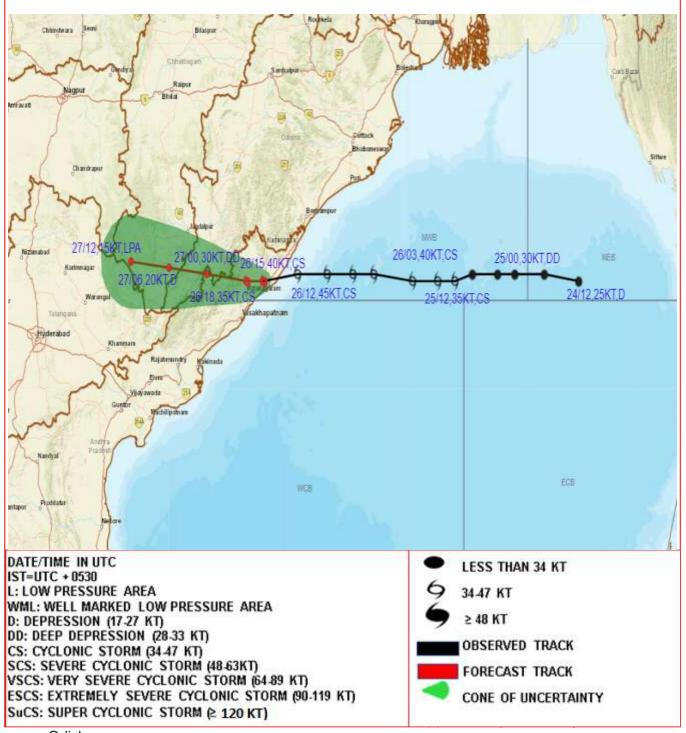
OBSERVED AND FORECAST TRACK ALONGWITH QUADRANT WIND DISTRIBUTION OF CYCLONIC STORM GULAB OVER NORTH COASTAL ANDHRA PRADESH BASED ON 1500 UTC OF 26TH SEPTEMBER, 2021



	IMPACT O	VER THE SEA		
MSW (knot/kmph)	Impact	Action Total suspension of fishing operations		
28-33 (52-61)	Very rough seas			
34-49 (62-91)	High to very high seas	Total suspension of fishing operations		
50-63 (92-117) Very high seas		Total suspension of fishing operations		
≥ 64 (≥118) Phenomenal		Total suspension of fishing operations		



OBSERVED AND FORECAST TRACK OF CYCLONIC STORM GULAB OVER NORTH COASTAL ANDHRA PRADESH BASED ON 1500 UTC OF 26^{TH} SEPTEMBER, 2021



Odisha.